

Figure 1 - View of the 1117ET gravel processing area on October 24, 2007.



Figure 2 - View of the same area during the current inspection on July 15, 2010



Figure 3 - View S of Pond No. 1 (see attached map). A topsoil stockpile is evident to the left of the pond (arrow).




Figure 4 - View of uncovered liner



Figure 5 - View S of Pond No. 2. Topsoil is stockpiled adjacent to the pond on the left.





Figure 6 - View N of Pond No. 3. Topsoil is stockpiled on the right in this view.

Snake River Sporting Club, LMO 1117 NW¼SE¼ Sec.32, T.39N., R.116W., Teton County, Wyoming Unreclaimed Mining Disturbances as of 2009



Base Map = 2009 National Agriculture Imagery Program (NAIP) Aerial Photography. Map prepared 10/11/10 by J. Erickson, Lander DEQ/LQD

C1Documents and SettingstjerickMy Documents/Jerick/Data/ET/Canyon Club 1117ET/2009 MAIP Imagery Map.mtd